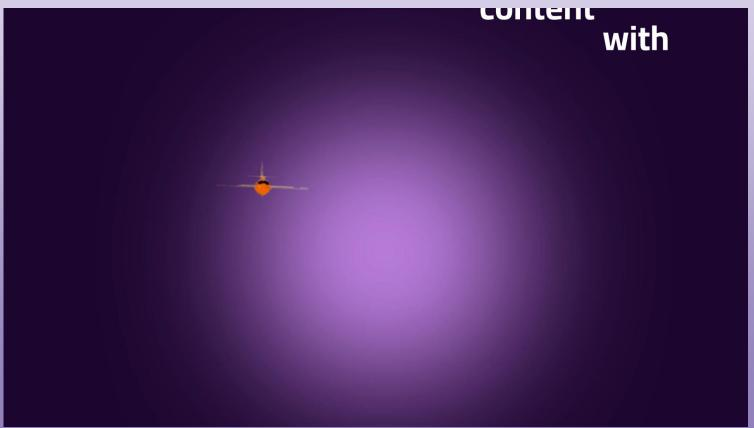
The Web3D Consortium: Web3D.org Extensible 3D (X3D)

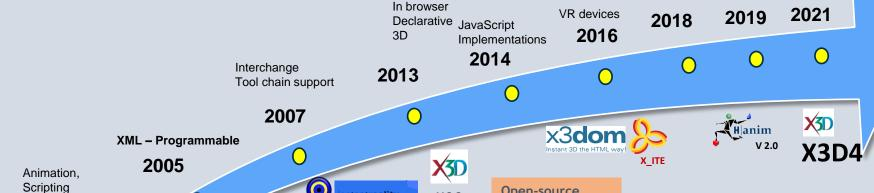




Web3D Progress 1997-2023



HTML5 qITF 3D Print 3D Scanning WebVR AR/VR





Annual Web3D Conference 1995-2023: our 28th Year!



Evolution

V 1.0

3D CONSORTIUM

web

Collaboration

V 2.0

Standardization

Democratization

3D Printing

HTML5

AR/VR²

Extensible for Convergence

Web, industry and standards bodies have been collaborating for a foundation for open interoperable enterprise 3D solutions

















. . . and many more!

www.web3D.org/liaisons

NEW RELEASES!

Four different open-source engines released for SIGGRAPH!

Chock-Full-O-Features and formats ~!



X3DOM.org: Javascript Engine - New Release 1.8.3



X_ITE Javascript Engine - New Release



Castle Game Engine



FreeWRL 6.1



More BOFs this week

X3D4 is Web3D Ready - A major upgrade to the X3D Graphics

- Monday, 7 August 2023 - 3:00 PM - 4:30 PM Pacific. Room 514.

3D Web Interoperability for the Metaverse

- Tuesday, 8 August 2023 - 1:00 PM - 3:00 PM Pacific. Room 514.



Virginia Tech

Nicholas Polys Immersive Cartography

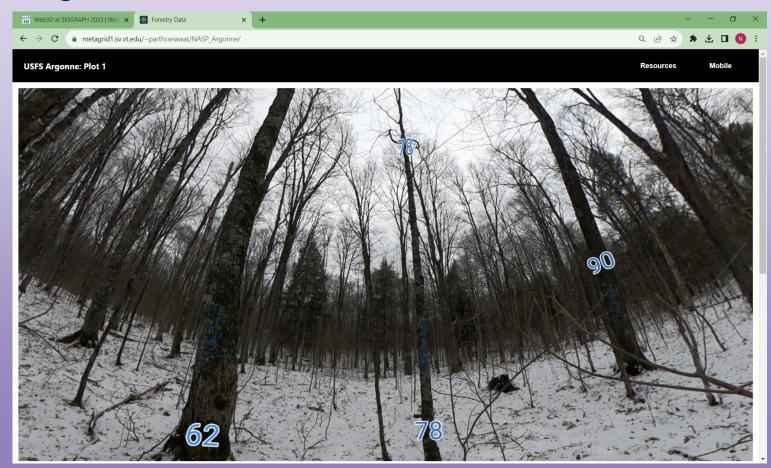
2022-2023 Highlights:



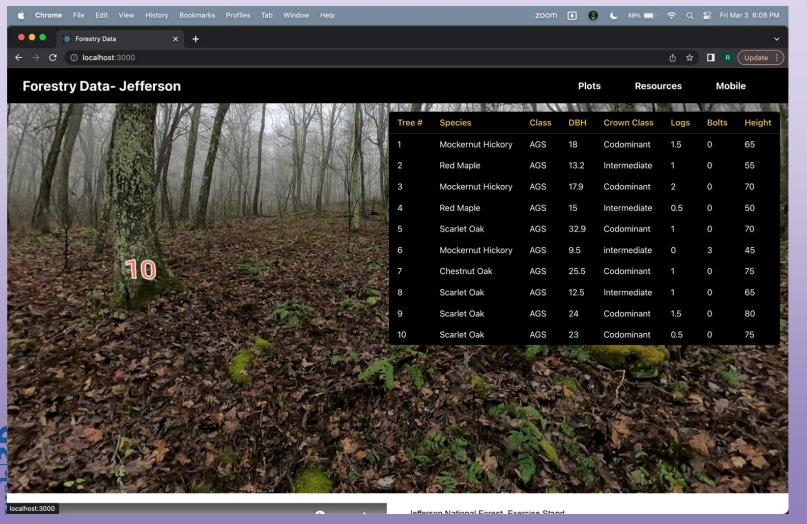
- USDA Professional Forestry Training
- Stroubles Creek Tour
- Construction Safety and Liability Management



USDA Professional Forestry Training







Scaling to 6 ecosystems and dozens of plots with

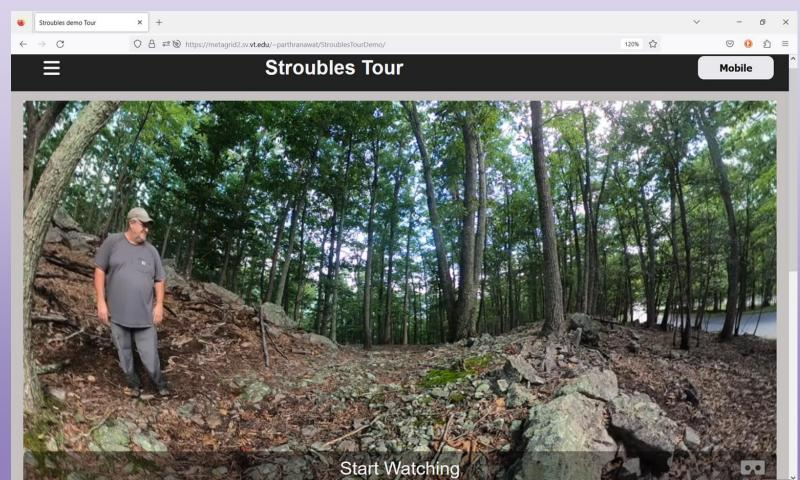
X3DOM + React

Paper: Web3D'21

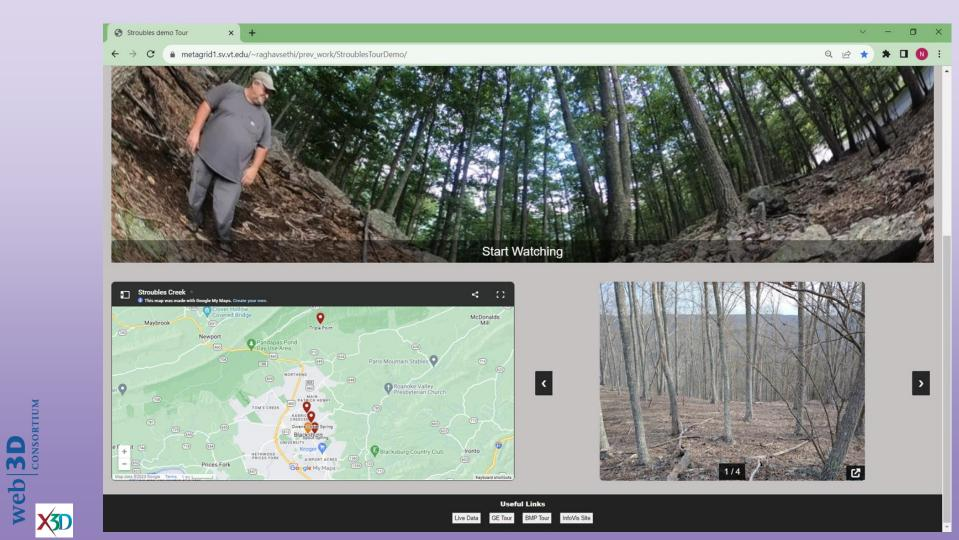


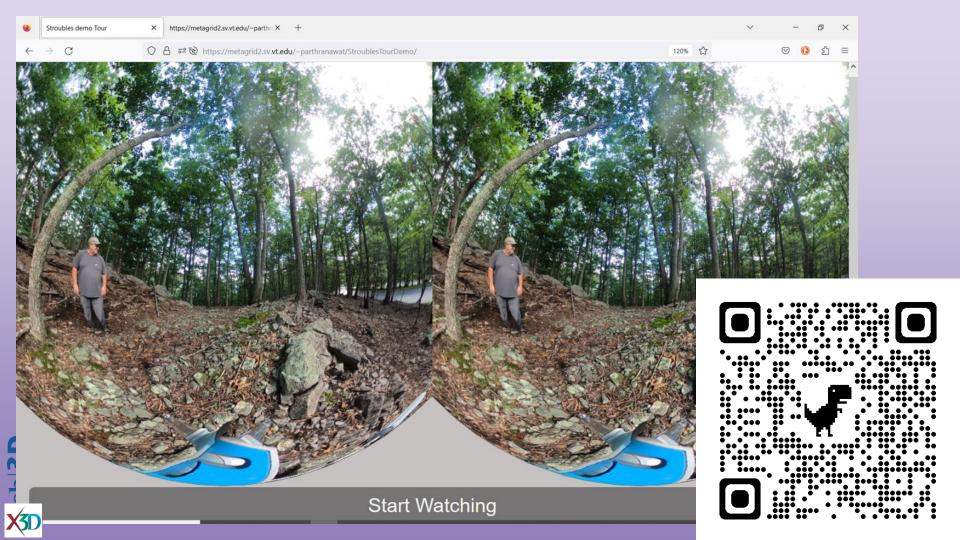


Stroubles CreekTour





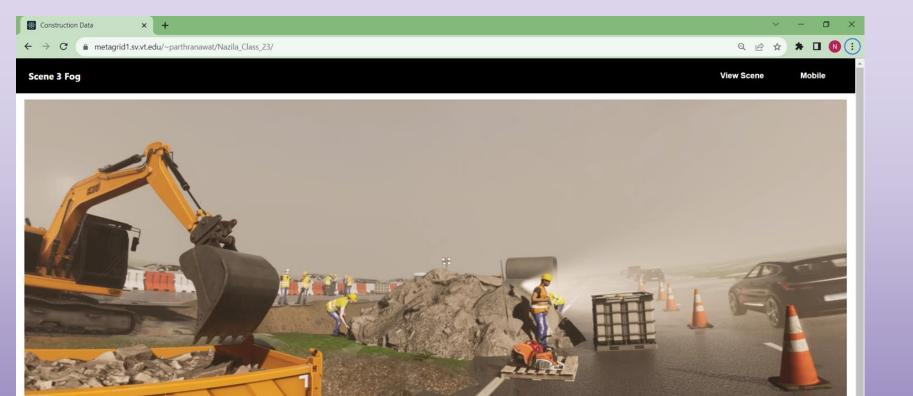




Construction
 Safety and Liability
 Management







Paper in ACM SIGGRAPH Web3D 2023!












MBARI - Mike McCann

Monterey Bay Aquarium Research Institute

3D Oceanographic Data Visualization with STOQS, an open source web application

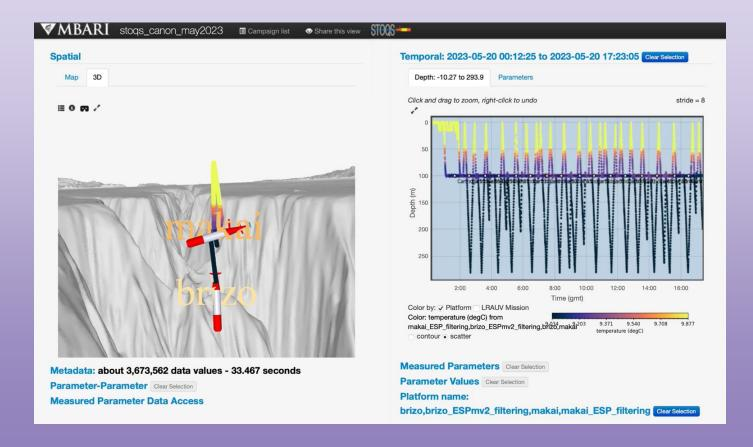


Robots collect a lot data...



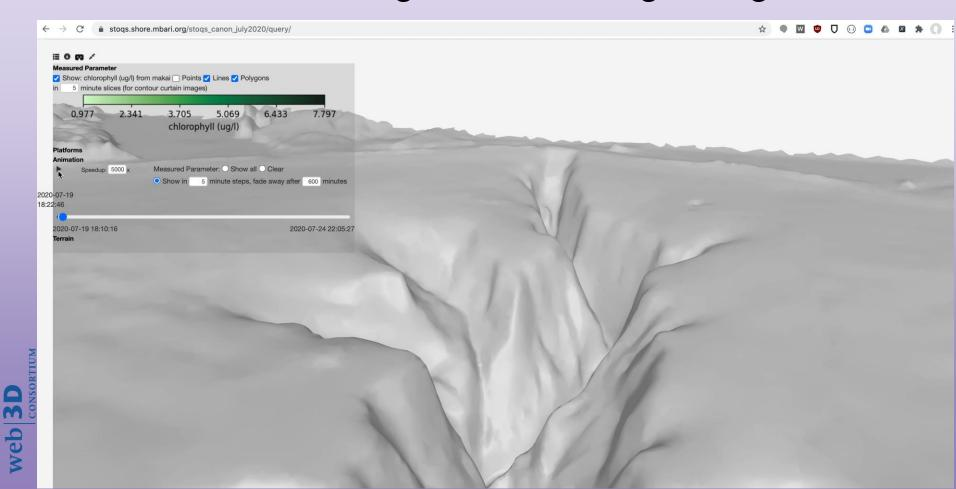


Humans need to understand it...





3 Dimensional moving fluid with life growing in it...



Web 3D Community

All the groups: CAD, Geospatial, Medical, ...

- Makes it easy to "view source" to build 3D scenes
- X3D nodes are building blocks that work in standard web technology

Future work

- Volume visualization of 4D simulation data
- Tileserver for extremely large scene exploration
- ... (what are your needs?)



Versar – Casey Gomez

USNA Annapolis

- Navy and Army
- Disparate Data Sources
- LiDAR, Imagery, GIS, CAD
- Georeferencing
- Survey Controls
- Geo to Local Transformation
- Tiling, Optimization
- UI Controls





Versar

Port of Gulfport, MS

- Navy and Marine Corps
- Data Collection Training Data
- LiDAR, Photogrammetry
- Survey Controls
- Geo Wrap
- Water Level
- Measuring Tool
- Movable Features
- UI Controls





More BOFs this week

X3D4 is Web3D Ready - A major upgrade to the X3D Graphics

- Monday, 7 August 2023 - 3:00 PM - 4:30 PM Pacific. Room 514.

3D Web Interoperability for the Metaverse

- Tuesday, 8 August 2023 - 1:00 PM - 3:00 PM Pacific. Room 514.



Web3D 2023 Metaverse Workshop

9-11 Oct 2023, San Sebastian, Spain - Tentative Program

2PM -5PM, Wednesday 11 OCtober 2023 f2f Metaverse Workshop and Meetup

- •Call for Speakers -
- Discussion topics
 - Scope & Use Cases
 - The Nature of Interoperability
 - WWW and device interfaces
 - Web Architecture & current standards
 - Paths to Interoperability
 - SDOs and engagement

•

•Review of the 3D Web Interoperability WG Deliverable



Join Our Global Community: Web3D.org!

